

2 1/2 2020 Newsletter



Last update: 29.06.2020

WP1: Halfway

This 3rd newsletter symbolizes a landmark in the MineHeritage Project, sponsored by EIT and EIT Raw Materials Academy. In these trying times that Europe is going through, MineHeritage partners doubled their efforts to successfully reach halfway through the project timeline. An outstanding European spirit made possible the multiple goals proposed by the consortium to be achieved.

During this #StayAtHome period, discovery adventures are already available at the project website https://mineheritage-project.eu and social networks, where 13 freely available booklets on selected Historical Mining Sites and one video regarding the 3D mapping of the Tibães Mine in Portugal can be explored. By the end of 2020, the MineHeritage Consortium will have produced an additional 13 new booklets and also 13 dissemination videos that will be freely available on our platforms.

The participation on several dissemination activities has helped the creation of new synergies with local stakeholders and has been a key factor in the dissemination of the importance of Raw Materials in the technological and social development of European communities throughout history.

We invite you to discover MineHeritage's third Newsletter and distribute it among your contacts. You can also join us through our website and social networks for more information and for a more interactive experience with the MineHeritage concept!

Consortium:













Università DEGLI STUDI di Padova







INESCTEC









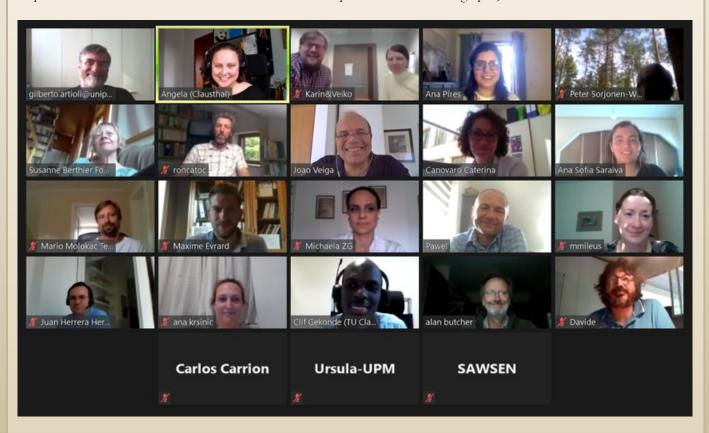


WP1: Project review H1/2020/Central CLC, 15th May 2020

The Project Coordinator was called upon by the Central CLC for the H1 Project Review on the 15th May 2020. MineHeritage was evaluated on the achievements for the first one-and-a-half-year duration of the project with special emphasis on COVID-19 impact and mitigation actions. We thank a very positive review and all evaluator's comments on the consortium good work! Due to the partners commitment, the "Project is over delivering"!

WP1: Midterm Meeting, 3rd June 2020

Due to travel limitations imposed by the current pandemic, the consortium adapted to this new reality and organized the Midterm Meeting using the Zoom platform. The original meeting was to be prepared by the Université Grenoble Alpes (UGA), where a technical visit was programmed to the historical mining site "Le Grand Filon, Site Minier des Hurtières". We were misfortunate not to profit from the close in person networking environment that always creates new venture possibilities, missing also the nice setting provided by Grenoble, France. Even so, this MineHeritage event on the 3rd of June 2020 brought together 25 participants from the 13 partners, that allowed for a discussion of the present state and future actions to be taken in the scope of the MineHeritage project.







WP1: EIT Innovation Hub Central CLC Newsletter

The MineHeritage Project was invited to be included in the EIT Innovation Hub Central CLC Newsletter of April 2020. It was an honour for MineHeritage to be part of this Newsletter with a one-page article.

Click here to view the Newsletter



Innovation Hub CLC Central **NEWSLETTER**

April 2020

Third MineHeritage Geocache

The Interpretation Centre for the Heritage of Banovina is the third MineHeritage Geocache! Check it out in Banovina region, Croatia or online

Cool Posters in synergy with rESEErve

In synergy with another KIC project, rESEErve - Mineral potential of the ESEE region, we produced two posters which are now displayed at the corridor of our Department at University of Zagreb — Faculty of Mining, Geology and Petroleum Engineering. Poster about 4 historical mining sites will be displayed permanently in Museum Radoba as well.







WP 3: The first 13 booklets are available


13 booklets with a total of 143 pages present selected MineHeritage sites all over Europe. Explore the sites with booklets. Just click on the booklet to view it.





WP4: 3D Mapping of Monastery of Tibães is completed















 \dots results will be integrated in the Game

Video of the making

WP5: Teaser on the Game and App

Can you solve these questions?

Above the ruins of Brandes, when you look towards the mountains, you see a gash in the mountain flank. What is it?

- A A dry stream
- B-A man-made canal to flush top-soil to uncover the silver-bearing vein
- C A geological feature
- D- The canal supplying drinking water to Brandes

How long was production time of the Rammelsberg mine?

- A 33 years
- B More than 1000 years
- C-165 years
- D-It was never in production?

Which element is used for corrosion protection?

- A Tin
- B Zinc
- C Silver
- D-Copper

Where is Porto Flavia located?

- A Sardinia
- B Sicily



WP 6: MineHeritage @ Dissemination events

January: Opening of the exhibition "Minerals-Superstars! From underground to home" at TalTech



16.01.: EIT RawMaterials Proposal Day, Sharing Experiences by INESC TEC

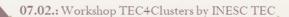
18.01.: Talk to 300 students and teachers in Novara by CNR



February: Environmental education training day "Get to know the earth's crust" by TalTech



05.02.: Speech on Acceptance and MineHeritage at the Colloquium "Fördertechnik im Bergbau" by CUT





03.03.: Visit promoted by

InterUp Student Association at INESC TEC

10.02.: Seminar during the second edition of the School "Analysis of Materials for Archaeology and Cultural Heritage" by UNIPD



06.03.: ExpoMinerals at UPM



06.03.: Public defense Master Thesis on MineHeritage project with INESC TEC

> 09.03.: British Finnish researchers event at GTK

16.03.: Class on "The Mining Heritage of the West" at UGA

Open ceremony of a new exhibition focusing on mineral wealth in the Tokaj region at TUKE

07.04: Steigerstammtisch at CUT

15.04: Startingevent of SteigerCollege at CUT




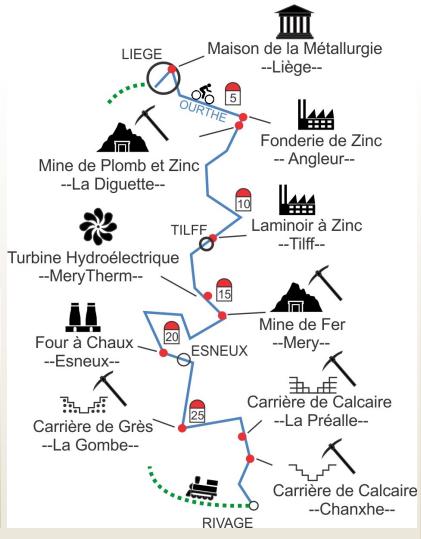


MineHeritage footprint in **Ourthe Valley**

The MineHeritage Route in the Ourthe Valley will be displayed with QR-Codes. The local authorities agreed on the placement of QR-Codes in front of historical MineHeritage sites along the Ourthe Valley in Belgiun. These QR-Codes refer to a website where the visitors could find information.







Click for more information:













or send an E-Mail to the Coordinator jpv@fct.unl.pt

